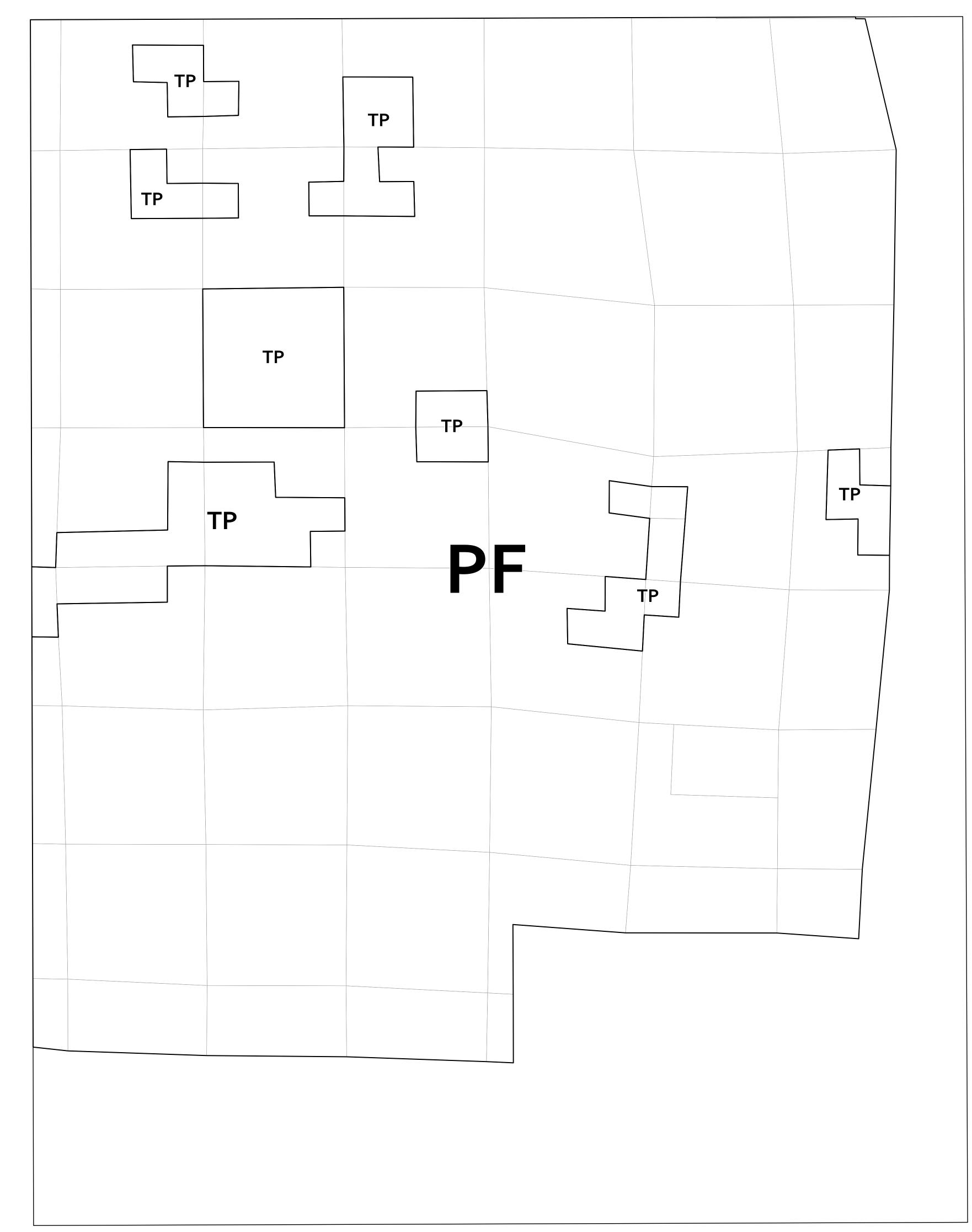
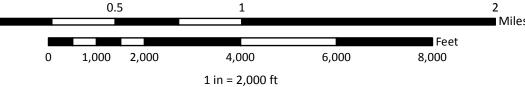
## **ZONING DISPLAY MAP**



SHEET 34



**ABBREVIATION KEY** 

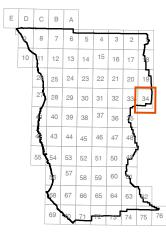
## ZONING DISPLAY MAP



PRODUCED 2013 MENDOCINO COUNTY PLANNING & BLDG. SVCS. THIS IS NOT AN ADOPTED MAP FOR DISPLAY PURPOSES ONLY Print Date: 5/23/2013

MC Mendocino Commercial AG Agricultural Lands **I1-CR** Inland Limited Industrial (Contract Rezone) **UR-CR** Upland Residential (Contract Rezone) **AG-CR** Agricultural (Contract Rezone) **UR-PD** Upland Residential (Planned Development) MFL Mendocino Forestland l2 Inland General Industrial AV Airport District **R1** Single Family Residential **MMU** Mendocino Mixed-Use **OS** Open Space **OS-CR** Open Space (Contract Rezone) R2 Two Family Residential **MOS** Mendocino Open Space C Coastal Commercial **C-PD** Coastal Commercial (Planned Development) R3 Multi Family Residential **MPF** Mendocino Public Facility PI Pinoleville Industrial C1 Inland Limited Commercial **RMR** Remote Residential MRM Mendocino Multi-Family Residential **PF** Public Facility C1-CR Inland Limited Commercial (Contract Rezone) PF-PD Public Facility (Planned Development) **RMR-DL** Remote Residential (Development Limitation) MRR Mendocino Rural Residential MSR Mendocino Suburban Residential C2 Inland General Commercial RC Rural Community **RMR-PD** Remote Residential (Planned Development) **C2-CR** Inland General Commercial (Contract Rezone) **RC-CR** Rural Community (Contract Rezone) RR Rural Residential MTR Mendocino Town Residential **C2-IS** Inland General Commercial (Isolated Service) RL Rangeland **RR-CR** Rural Residential (Contract Rezone) GPD Gualala Planned Development **GVMU** Gualala Village Mixed Use FL Forestland **RL-PD** Rangeland (Planned Development) **RR-DL** Rural Residential (Development Limitation) SR Suburban Residential GHMU Gualala Highway Mixed Use FV Fishing Village **RR-PD** Rural Residential (Planned Development) GI Gualala Industrial I Coastal Industrial **TP** Timberland Production **RR-PD-DL** Rural Residential (Planned Development Limitation) **RR\_[RR\_]** Variable Density Zone (see note below) l1 Inland Limited Industrial **UR** Upland Residential RV Rural Village

HULL MOUNTAIN USGS QUADRANGLE BASE



Zoning designations shown in [brackets] (coastal zone only) indicate 'variable density zones'. Per county code Sec. 3.8-10 In order to be developed to the smaller parcel size, areas indicated on the map as having a variable density zoning classification shall be required to be served by a public water system which utilizes surface waters, and which does not impact upon the ground water resource, or by completion of a hydrological study which supports those greater densities.