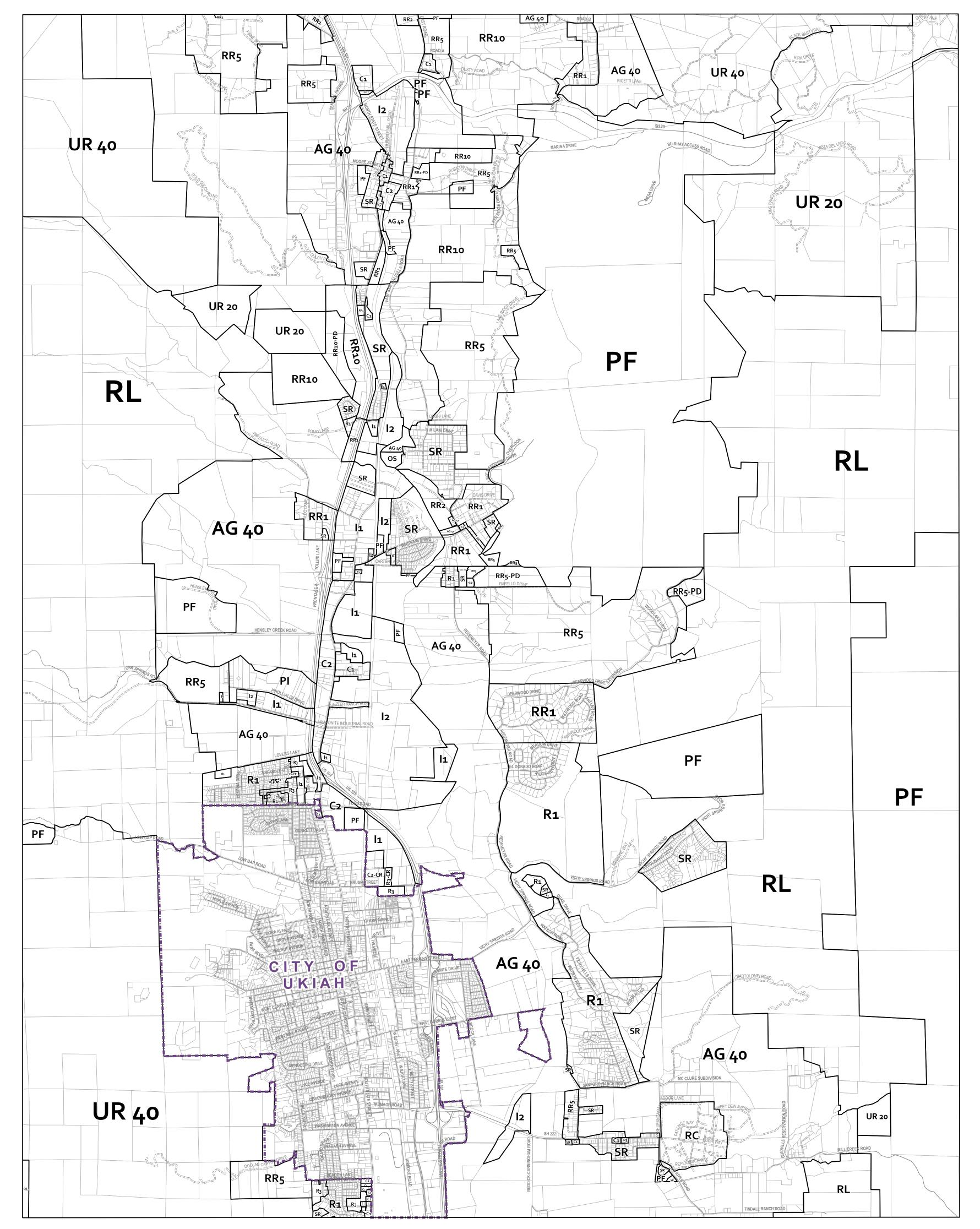
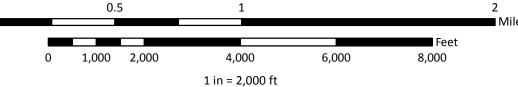
## ZONING DISPLAY MAP



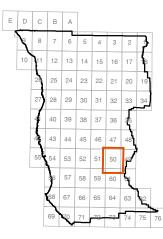
SHEET 50



**ABBREVIATION KEY** 

## AG Agricultural Lands MC Mendocino Commercial **I1-CR** Inland Limited Industrial (Contract Rezone) **UR-CR** Upland Residential (Contract Rezone) 12 Inland General Industrial **UR-PD** Upland Residential (Planned Development) **AG-CR** Agricultural (Contract Rezone) MFL Mendocino Forestland AV Airport District **OS** Open Space **R1** Single Family Residential **MMU** Mendocino Mixed-Use **R2** Two Family Residential **MOS** Mendocino Open Space C Coastal Commercial **OS-CR** Open Space (Contract Rezone) **C-PD** Coastal Commercial (Planned Development) R3 Multi Family Residential PI Pinoleville Industrial **MPF** Mendocino Public Facility **C1** Inland Limited Commercial PF Public Facility **RMR** Remote Residential MRM Mendocino Multi-Family Residential **C1-CR** Inland Limited Commercial (Contract Rezone) **PF-PD** Public Facility (Planned Development) **RMR-DL** Remote Residential (Development Limitation) MRR Mendocino Rural Residential **RMR-PD** Remote Residential (Planned Development) C2 Inland General Commercial RC Rural Community MSR Mendocino Suburban Residential RR Rural Residential C2-CR Inland General Commercial (Contract Rezone) RC-CR Rural Community (Contract Rezone) MTR Mendocino Town Residential **C2-IS** Inland General Commercial (Isolated Service) RL Rangeland **RR-CR** Rural Residential (Contract Rezone) **GPD** Gualala Planned Development **RL-PD** Rangeland (Planned Development) FL Forestland **RR-DL** Rural Residential (Development Limitation) GVMU Gualala Village Mixed Use FV Fishing Village SR Suburban Residential **RR-PD** Rural Residential (Planned Development) **GHMU** Gualala Highway Mixed Use **TP** Timberland Production **RR-PD-DL** Rural Residential (Planned Development Limitation) I Coastal Industrial GI Gualala Industrial **RR\_[RR\_]** Variable Density Zone (see note below) I1 Inland Limited Industrial **UR** Upland Residential **RV** Rural Village

## **UKIAH** USGS QUADRANGLE BASE



Zoning designations shown in [brackets] (coastal zone only) indicate 'variable density zones'. Per county code Sec. 3.8-10 In order to be developed to the smaller parcel size, areas indicated on the map as having a variable density zoning classification shall be required to be served by a public water system which utilizes surface waters, and which does not impact upon the ground water resource, or by completion of a hydrological study which supports those greater densities.

## ZONING DISPLAY MAP



PRODUCED 2018 MENDOCINO COUNTY PLANNING & BLDG. SVCS. THIS IS NOT AN ADOPTED MAP FOR DISPLAY PURPOSES ONLY Print Date: 12/5/2018